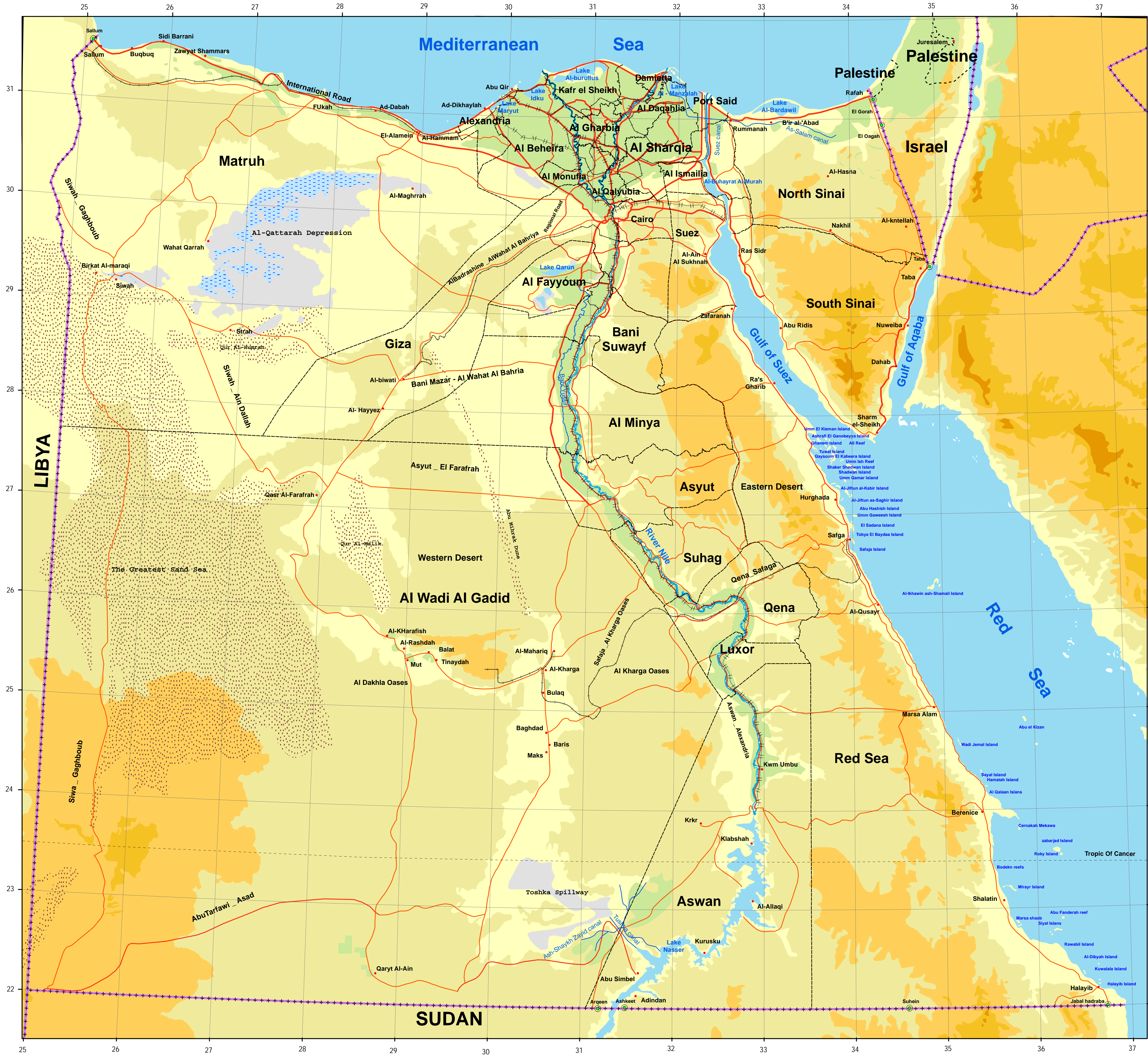
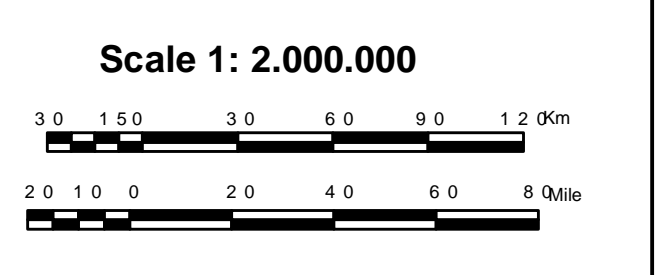
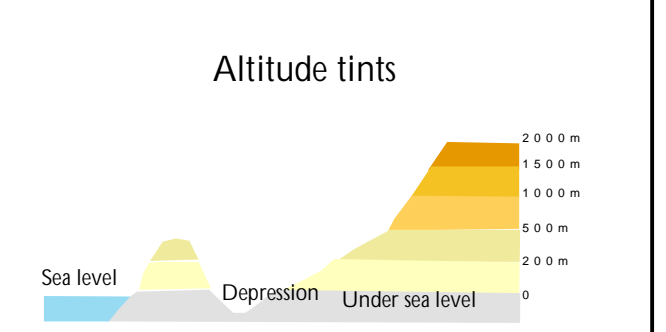


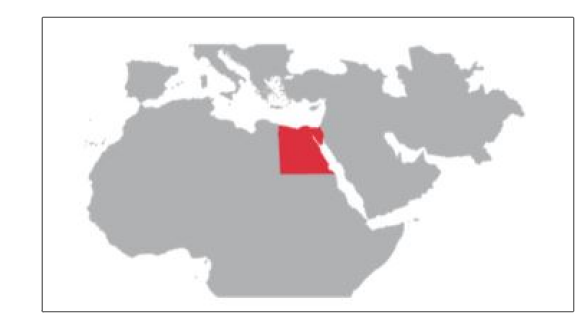
# Arab Republic Of Egypt



- Legend**
- Gate
  - Governorate capital
  - Cities
  - International airport
  - Domestic airport
  - Mosque
  - Monastery
  - Tourist site
  - Historical site
  - Pyramids
  - Wells - Springs
  - International boundary
  - Governor boundary
  - Canals
  - Dual carriage road
  - Main road
  - Secondary road
  - Track
  - Double railway
  - Single railway
  - Water stream
  - Sabakhah
  - Lakes
  - Valleys
  - Sand dunes
  - The Capital
  - Cultivation



This map can't be used, copied or update without official licence from Egyptian General Survey Authority EGSA  
 All rights are reserved by EGSA according Act 82 Year 2002  
 Printed by Aerial Survey Department ASD in 2020



P.O. 63 Orman - Jiza Fax 37484890 Tel. 37484904  
 Address: 1 Abd el-Salam Aref - Orman - Jiza  
 web: www.esa.gov.eg